



Bow Concord I-93 Improvements

Public Informational Meetings

February 14, 2018

February 15, 2018





Project History/Review

 Project Development Process
 Key Resources



- Public Informational Meetings Summary
- Alternatives Development
 - I-93 Corridor
 - o I-89 Area
 - Exit 12
 - Exit 13
 - Exit 14/15
- Preferred Alternative
- Next Steps










Project History/ Project Development Process



Part A – Planning (2002 - 2008)

- Problem & Goal Statements
- Range of Reasonable Alternatives
- Determine Level of Environmental Document
- Prepare Summary/Classification Report

Red List Bridges (2008 - 2016)

- Exit 14 Rehabilitation
- I-93 over I-89 Replacement
- Exit 12 Replacement

Part B - Scoping (2013 - 2018)

- Select Preferred Alternative
- Environmental Documentation (EA)
- Public Hearing
- Part C Final Design





NEPA Process

- Agency & Public "Scoping" Throughout the NEPA Process
 - Agency Consultation (DES / Corps / DHR / EPA / DHR)
 - City / Town /Planning Commission (Concord / Bow / CNHRPC)
 - Public Input (Public Meetings / website contact)
- Inventory of Resources and Socio-Economic Conditions
- Determination of Impacts (Beneficial and Adverse)
- Environmental Assessment (EA) is Published (est. May 2018)
- Public Review & Comment Period of the EA
- FHWA Decision (FONSI or prepare an EIS)





Key Resources

- Wetlands
- Floodplains
- Recreational Areas & Trails
- Conservation Land
- Farmland
- Wildlife & Fisheries
- Historic Properties
- Archaeology









Wetlands







Floodplains







Recreational Areas & Trails

Kiwanis Waterfront Park



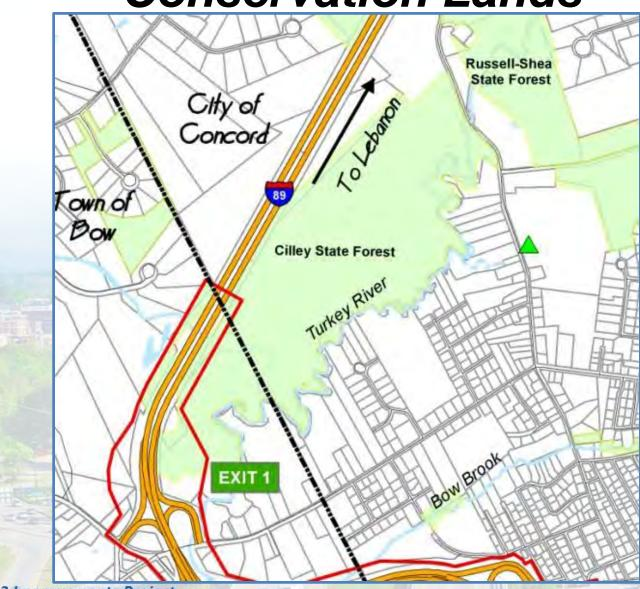


Terrill Park





Conservation Lands







Active Farmland







Wildlife & Fisheries









Historic Properties







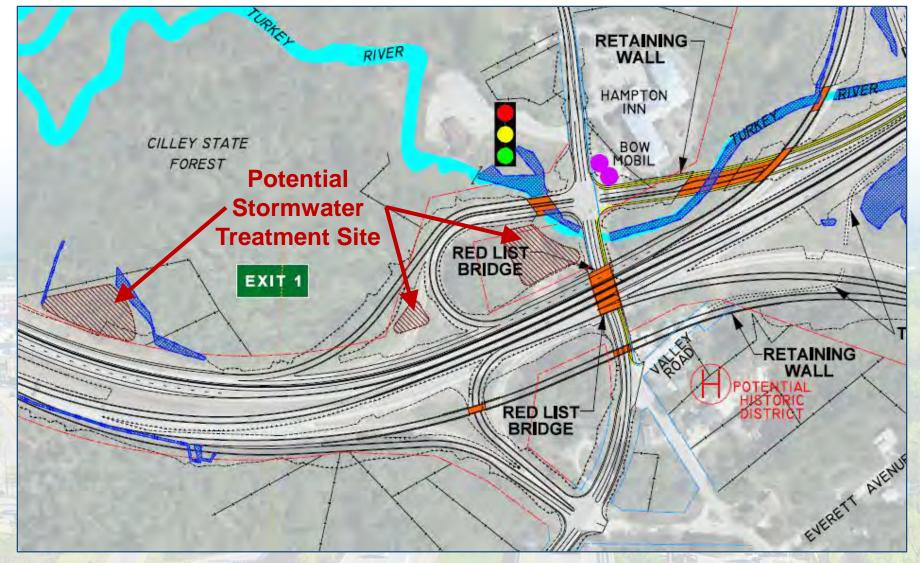
Other Resources Under Study

- Noise Study
- Air Quality Study
- Contaminated Sites including Groundwater
- Archaeology
- Groundwater Protection / Public Wells
- Socio-Economic Study
- Environmental Justice
- Visual Resources





Stormwater Treatment







Public Informational Meetings

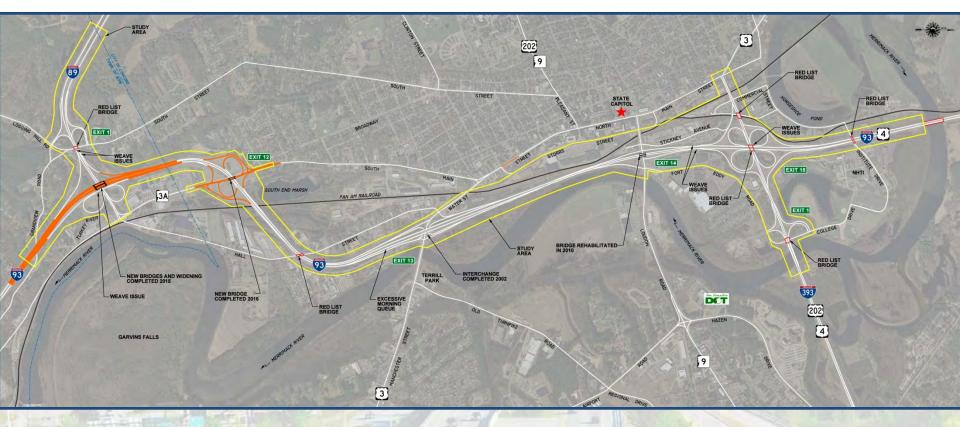
- May 31, 2017 Bow, NH 70 Attendees
- June 1, 2017 Concord, NH 40 Attendees
- Exit 14-15 Visualizations
- Verbal Comments, Written Comments, E-mail
 Comments, Website Comments







Alternatives Development



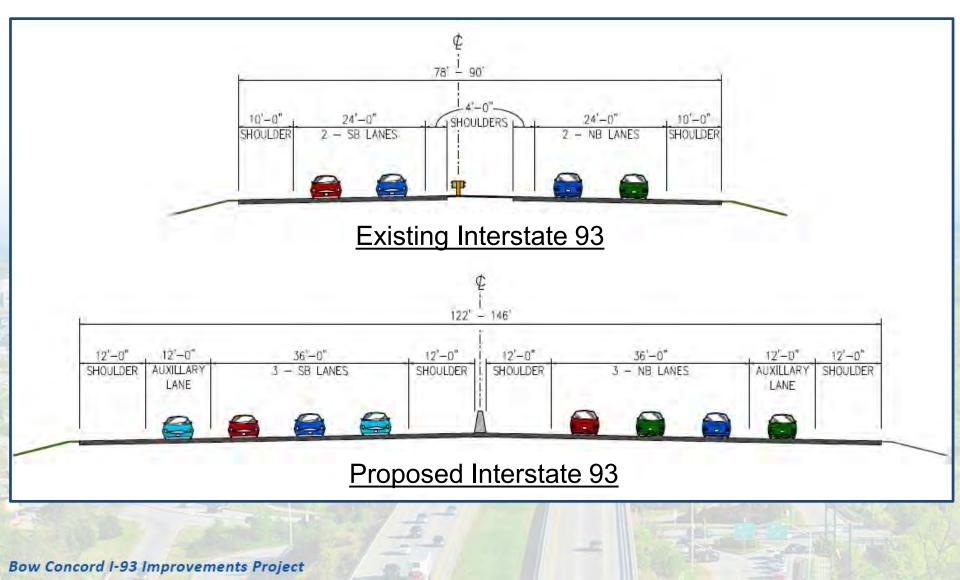








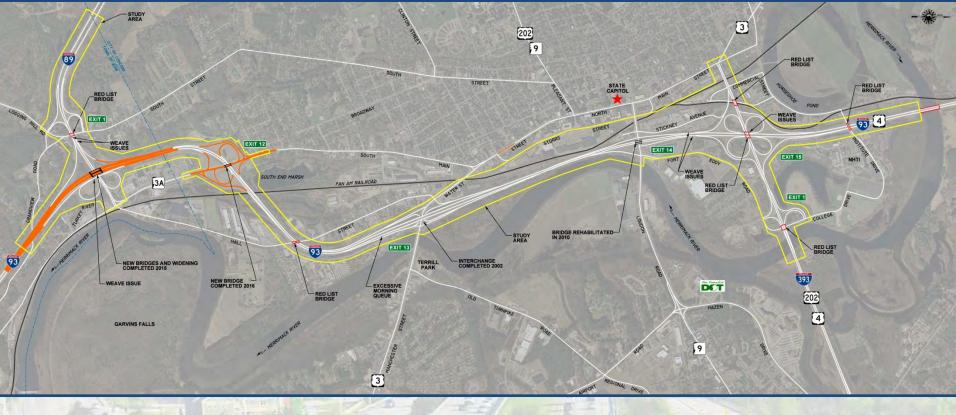
I-93 Typical Sections







Alternatives Development











Alternatives Development



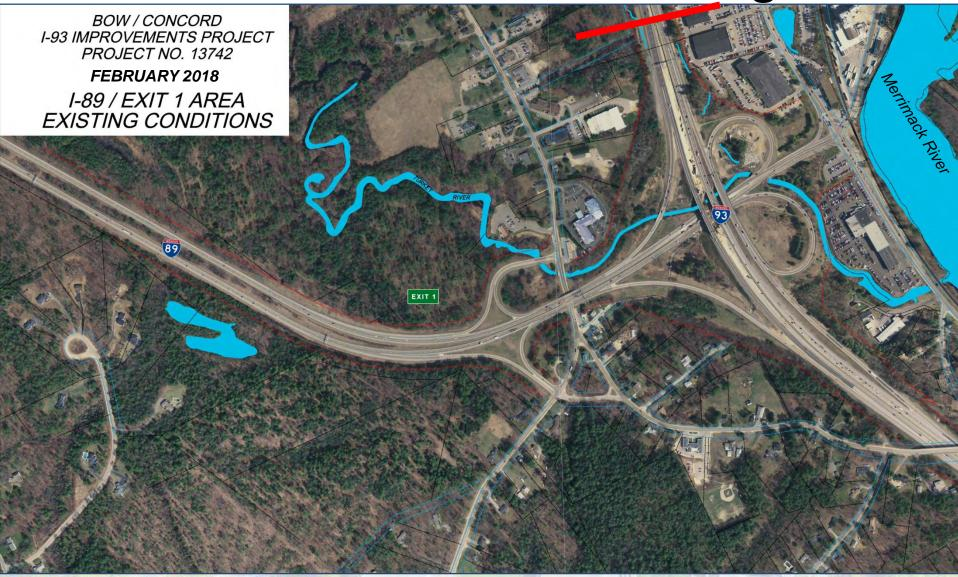








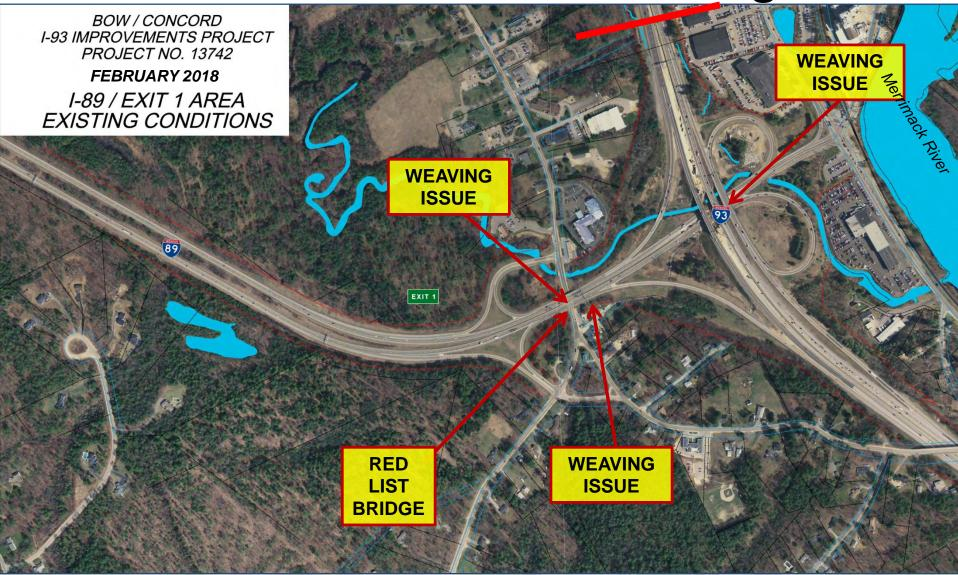
I-89 / Exit 1 Area - Existing







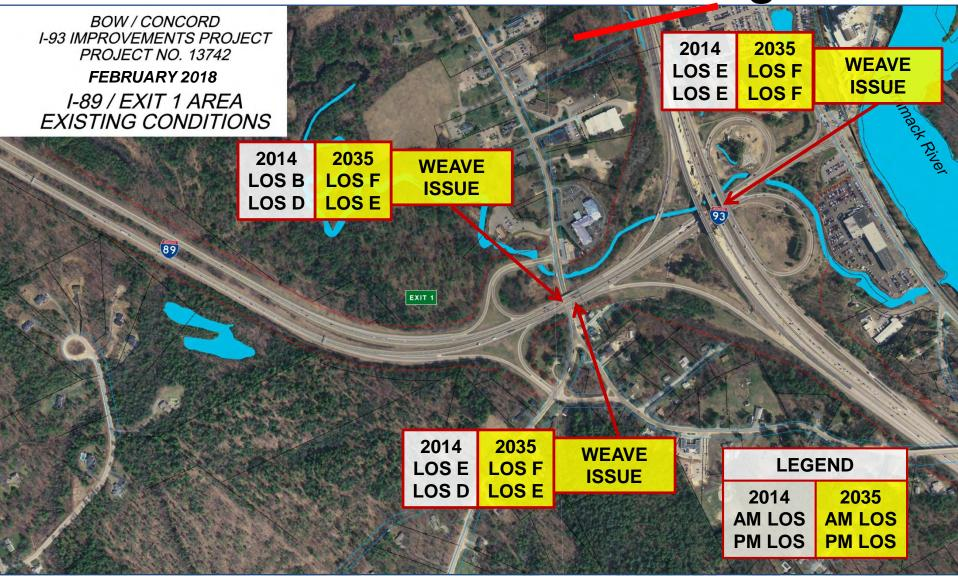
I-89 / Exit 1 Area - Existing







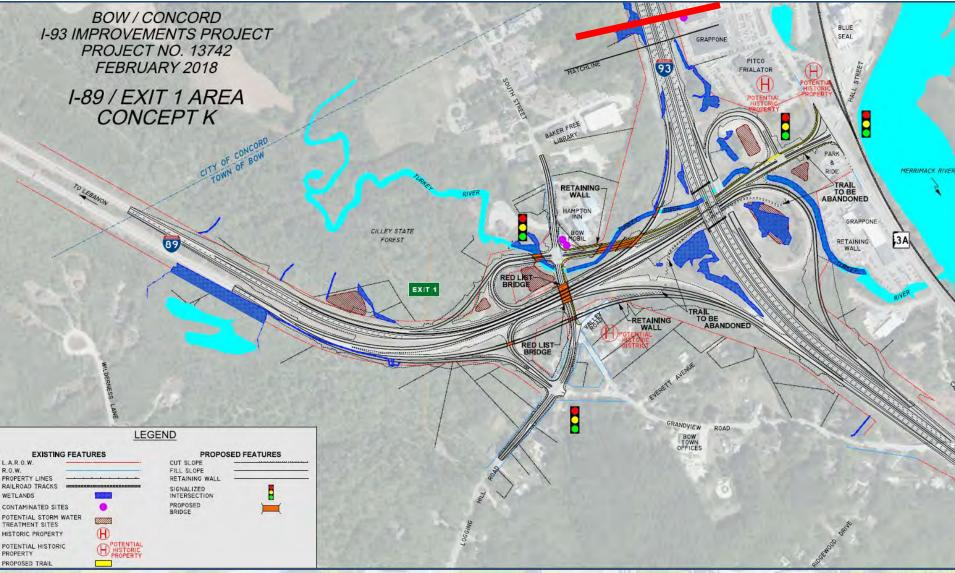
I-89 / Exit 1 Area - Existing







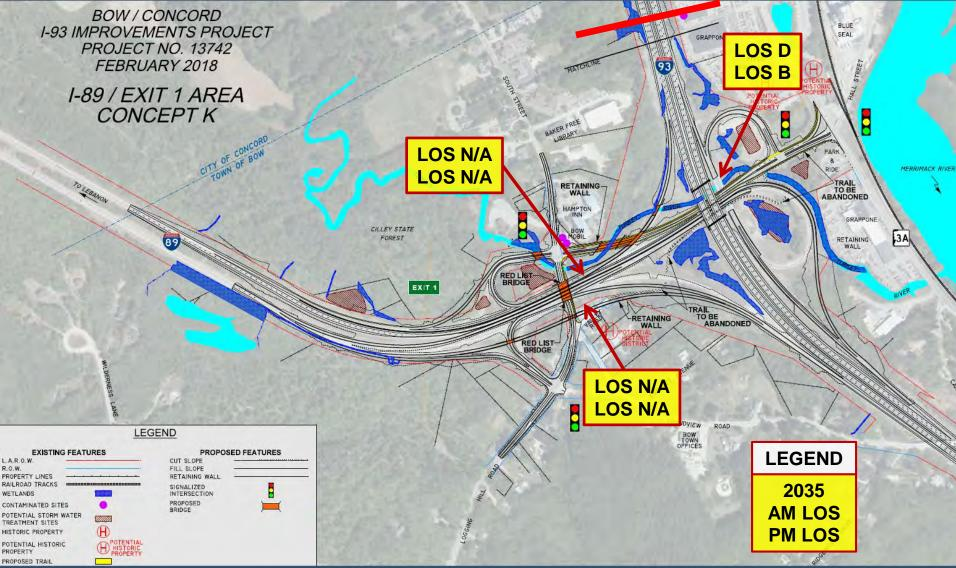
I-89 / Exit 1 Area - Preferred







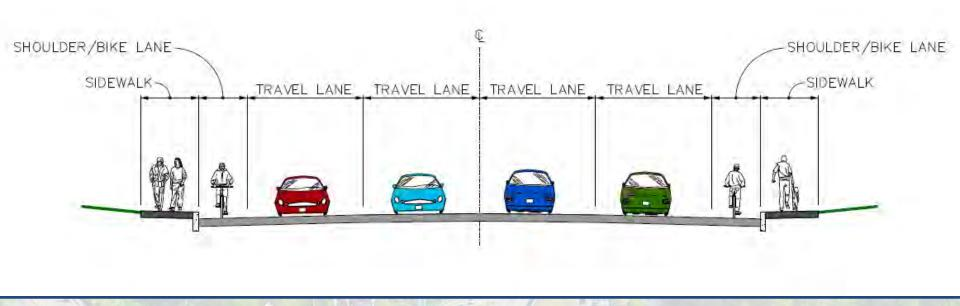
I-89 / Exit 1 Area - Preferred







Bicycle / Pedestrian Accommodation







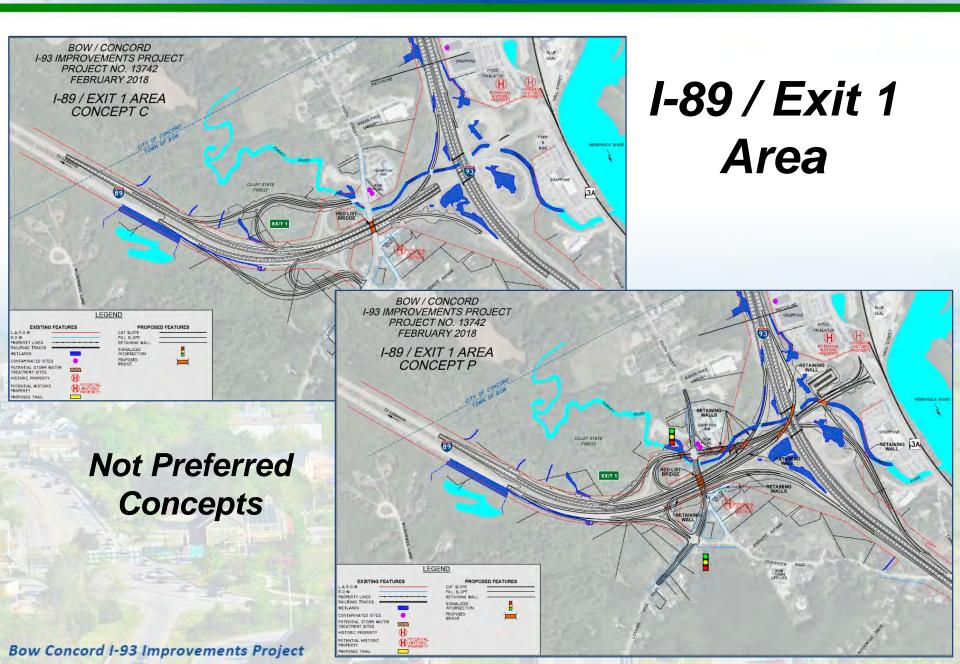


Bicycle / Pedestrian Accommodation













I-89 Area Comparison

CONSIDERATION	CONCEPT C	CONCEPT K	CONCEPT P
Exit 1 To I-93 Weaves	Improved	Eliminated	Eliminated
I-93 NB To I-89 NB Weave	No Change	Improved	Eliminated
I-89 To Route 3A Access	No Change	Via Exit 1 or Via I-93 Exit 12	Via Exit 1 or Via I-93 Exit 12
Property Impacts	Cilley State Forest & Private Parcels	Cilley State Forest, Bow Mobil & Private Parcels	Cilley State Forest, Bow Mobil & Private Parcels
# Red List Bridges	1	1	1
# New Bridges	0	4	5
Project Cost	\$34.1 M	\$65.6 M	\$92.8 M

-





I-89 Area Comparison

RESOURCES	CONCEPT C	CONCEPT K	CONCEPT P
Wetlands	0.6 Acres	0.7 Acres	1.8 Acres
Conservation Land	5.3 Acres	0.7 Acres	0.7 Acres
	of Cilley State	of Cilley State	of Cilley State
	Forest (+4.3 Ac)	Forest	Forest
Wildlife	 2 State-listed	 2 State-listed	 2 State-listed
	Species 2 Species of	Species 2 Species of	Species 2 Species of
	Concern Fish Habitat	Concern Fish Habitat	Concern 2 Fish Habitat
Historic Properties	Bow Mills Historic	Bow Mills Historic	Bow Mills Historic
	Area	Area	Area





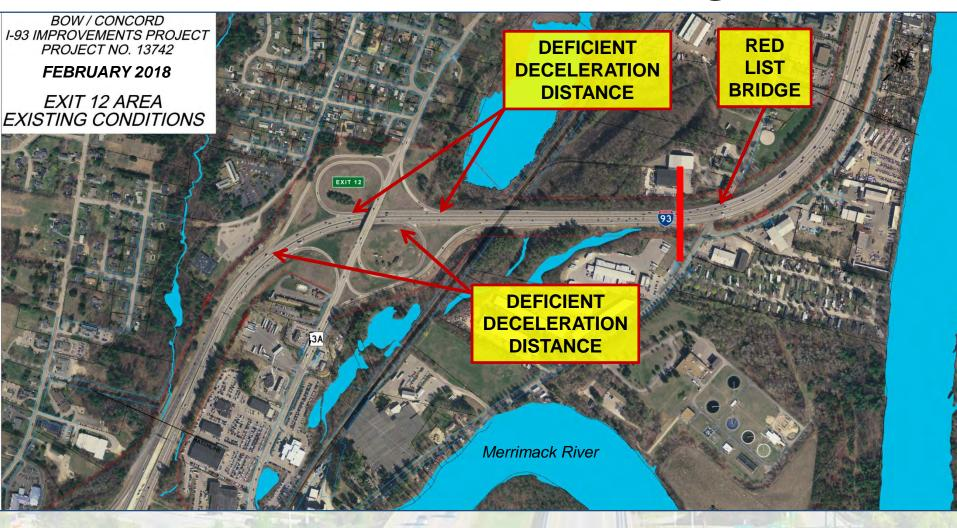
Exit 12 Area - Existing







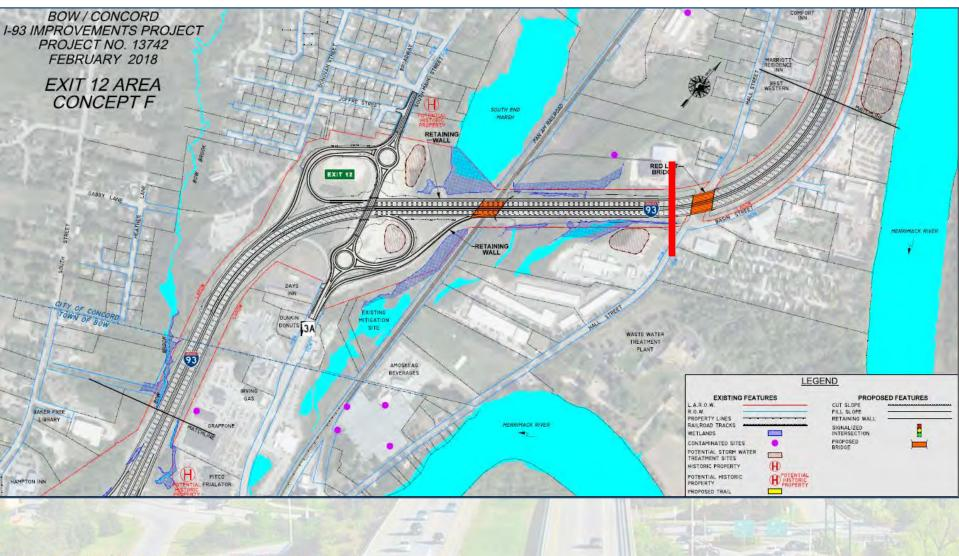
Exit 12 Area - Existing







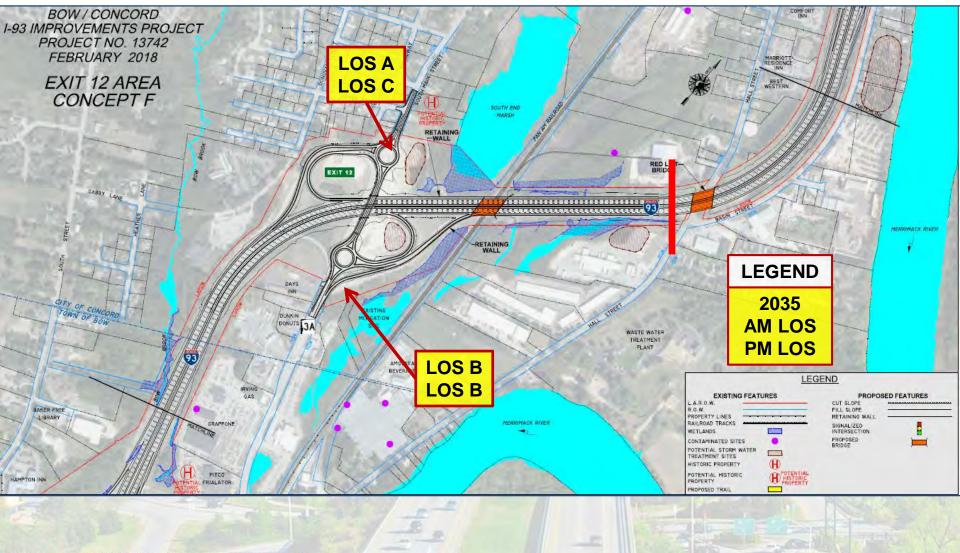
Exit 12 Area - Preferred







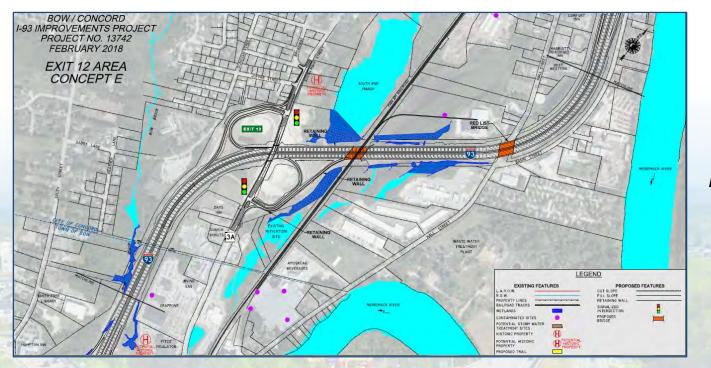
Exit 12 Area - Preferred







Exit 12 Area



Not Preferred Concept





Exit 12 Area Comparison

CONSIDERATION	CONCEPT E	CONCEPT F
Level of Service (AM/PM)	LOS C/C with Queuing	LOS A/C with little Queuing
Property Impacts	Partial Impacts along Route 3A	Partial Impacts along Route 3A
# Red List Bridges	0	0
# New Bridges	0	0
Project Cost	\$36.1 M	\$33.8 M





Exit 12 Area Comparison

RESOURCES	CONCEPT E	CONCEPT F
Wetlands	0.5 Acres	0.5 Acres
Conservation Land	0.0 Acres	0.0 Acres
Wildlife	2 State-listed Species	2 State-listed Species
Historic Properties	S. Concord / Weeks Garden District	S. Concord / Weeks Garden District





Exit 13 Area - Existing







Exit 13 Area - Existing



Bow Concord I-93 Improvements Project

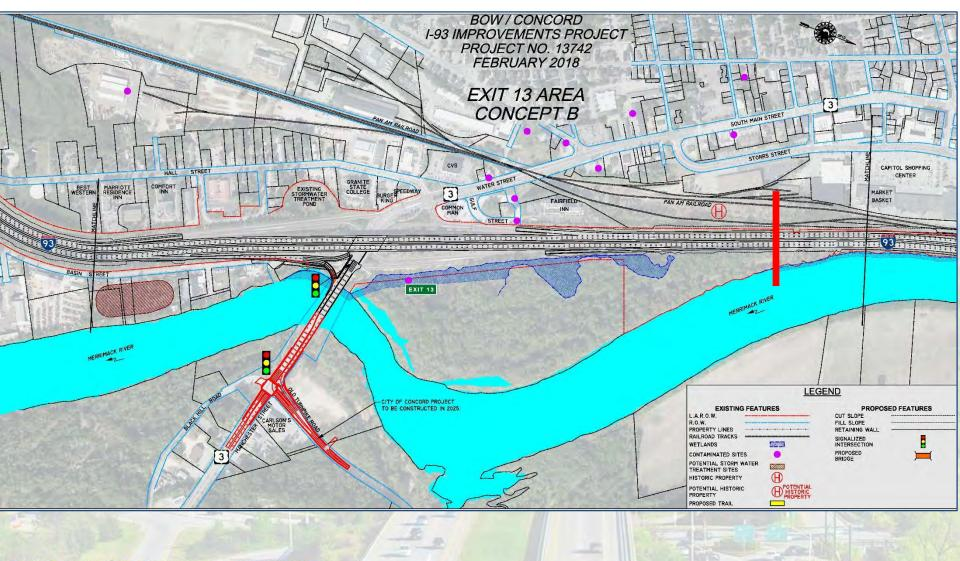


STREET,





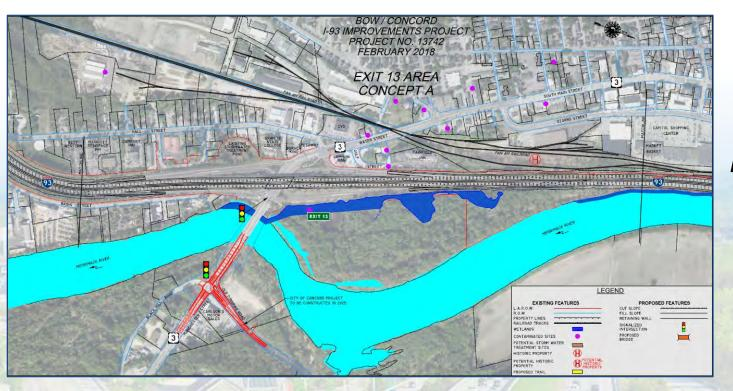
Exit 13 Area - Preferred







Exit 13 Area



Not Preferred Concept





Exit 13 Comparison

CONSIDERATION	CONCEPT A	CONCEPT B	
Queuing on NB Exit Ramp	Onto I-93 by 2035	Acceptable	
Property Impacts	None	1 Private Parcel	
# Red List Bridges	1	1	
# New Bridges	0	1	
Project Cost	\$33.2 M	\$38.4 M	





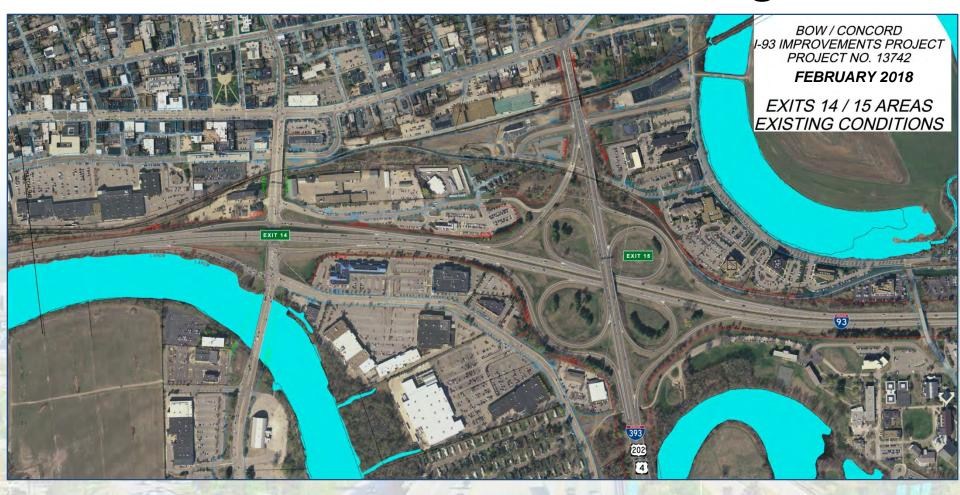
Exit 13 Comparison

Wetlands Conservation Land	0.0 Acres 0.0 Acres	0.1 Acres 0.0 Acres	
Conservation Land	0.0 Acres	0.0 Acres	
Wildlife •	 2 State-listed Species Fish Habitat 1 Exemplary Community 	 2 State-listed Species Fish Habitat 1 Exemplary Community 	
Historic Properties	N/A	N/A	





Exit 14 / 15 Area - Existing







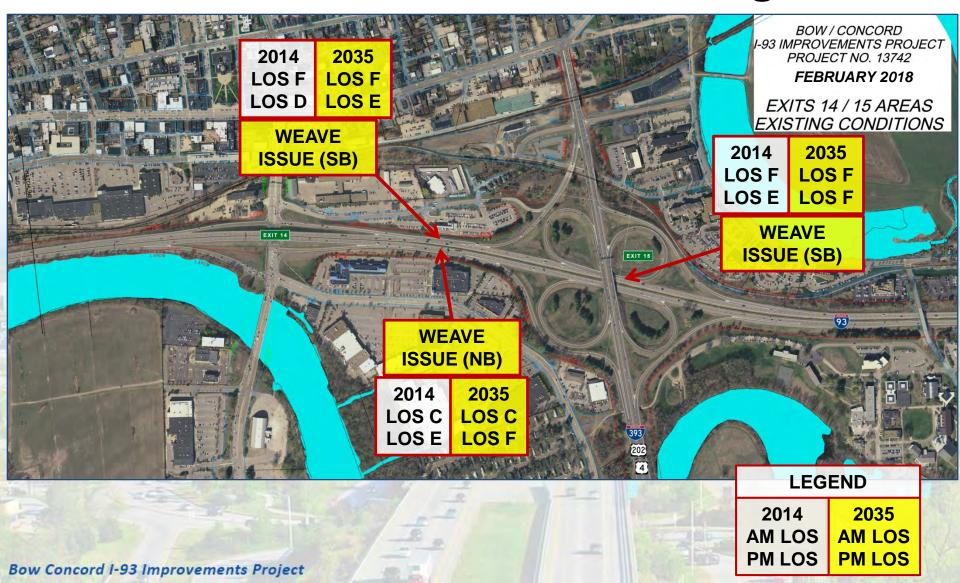
Exit 14 / 15 Area - Existing







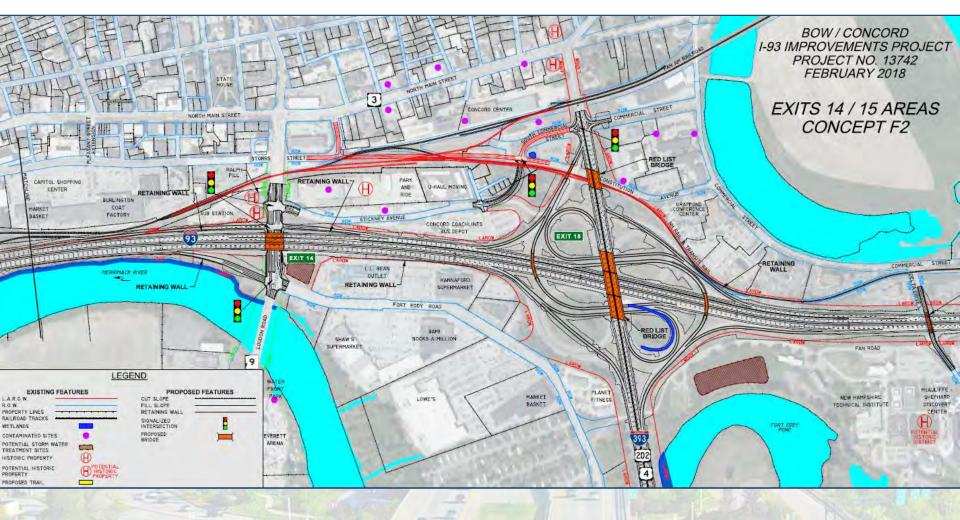
Exit 14 / 15 Area - Existing







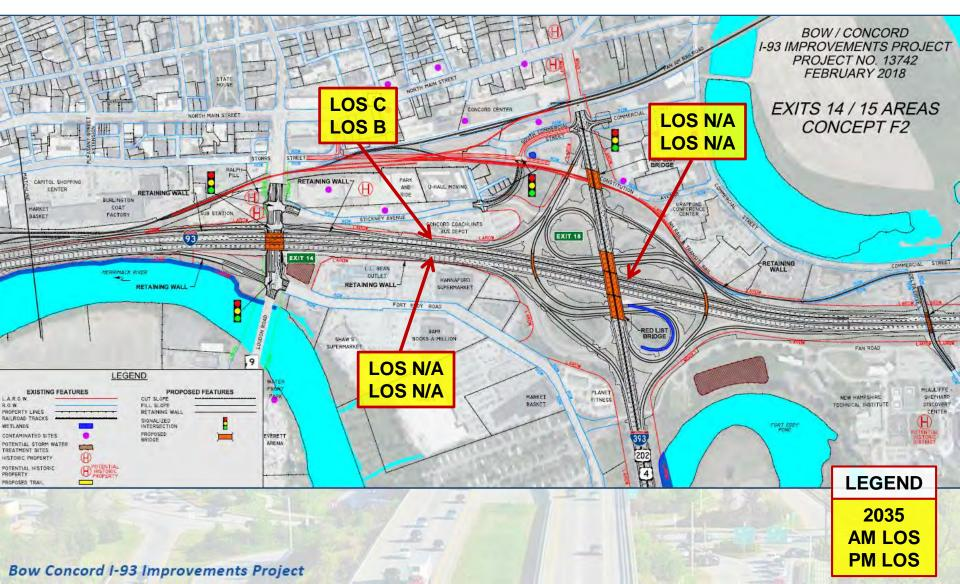
Exit 14 / 15 Area - Preferred





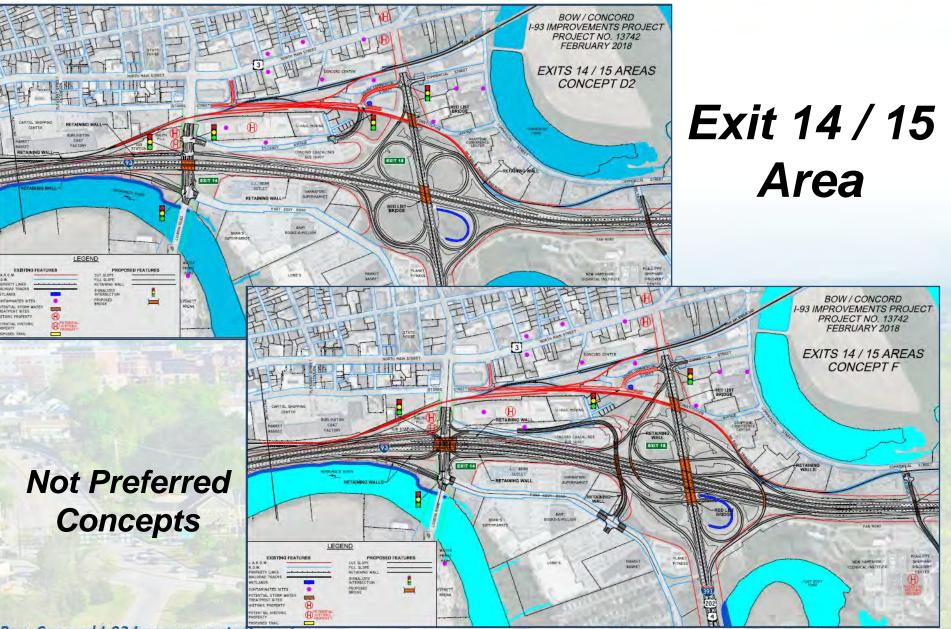


Exit 14 / 15 Area - Preferred













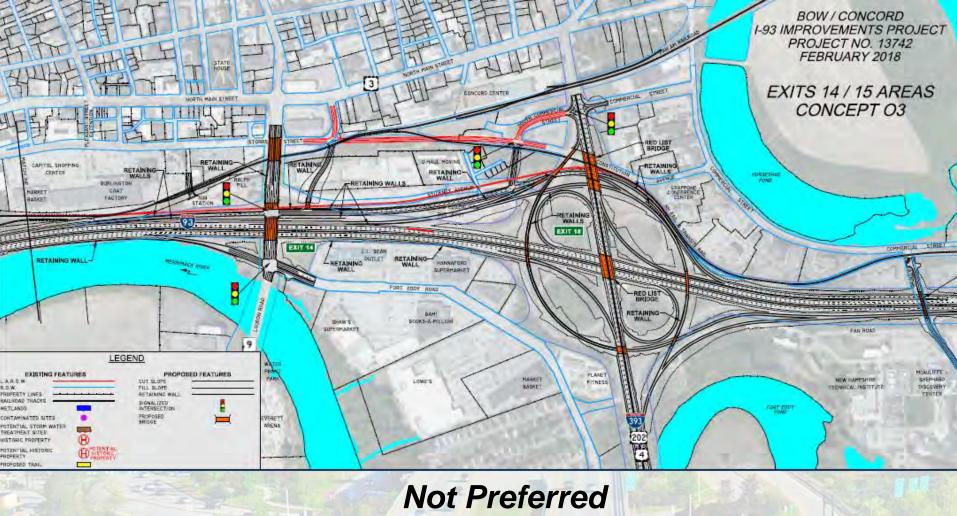
Bicycle / Pedestrian Accommodation







Exit 14 / 15 Area



Concept





Exit 14 / 15 Comparison

CONSIDERATION	CONCEPT D2	CONCEPT F	CONCEPT F2	CONCEPT O3	
Exit 14 to Exit 15 Weaves	Improved	C-D Roads	C-D Road (SB) Eliminated (NB)	Eliminated	
Exit 15 Weaves	Improved	Eliminated	Eliminated	Eliminated	
NB Entrance Ramp at Exit 14	Eliminated	No Change	Eliminated	Eliminated	
Property Impacts	None	Ralph Pill Bldg., Unitil Sub Station, & Burlington	None	Bus Station	
# Red List Bridges	4	4	4	4	
# New Bridges	0	4	2	7	
Project Cost	\$91.5 M	\$188.9 M	\$125.0M	\$170.8 M	





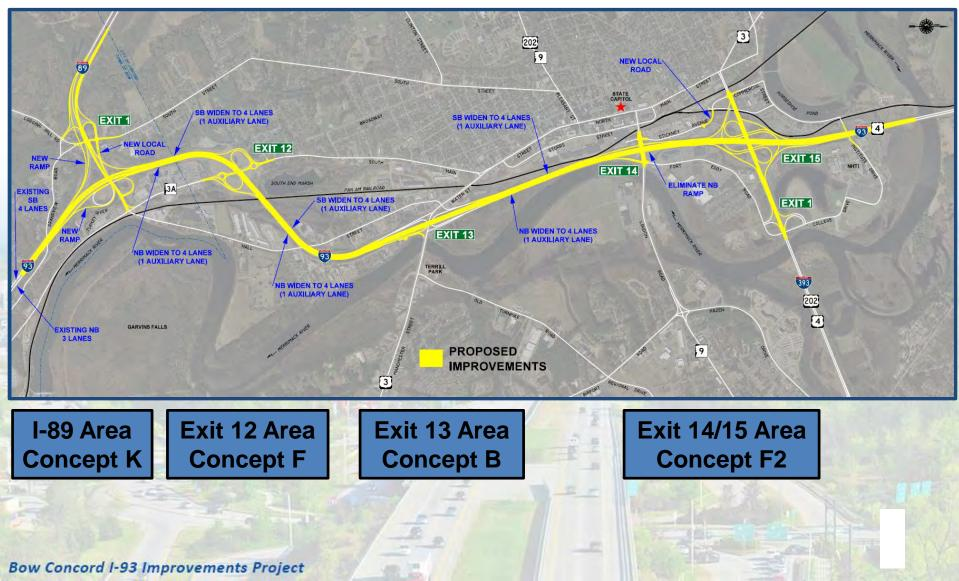
Exit 14 / 15 Comparison

RESOURCES	CONCEPT D2	CONCEPT F	CONCEPT F2	CONCEPT O3	
Wetlands	0.3 Acres	0.4 Acres	0.5 Acres	0.2 Acres	
Conservation Land	0.0 Acres	0.0 Acres	0.0 Acres	0.0 Acres	
	 2 State-listed 	 2 State-listed 	•2 State-listed	 2 State-listed 	
1	Species	Species	Species	Species	
Wildlife	Fish Habitat	Fish Habitat	Fish Habitat	Fish Habitat	
	•1 Exemplary	•1 Exemplary	•1 Exemplary	•1 Exemplary	
	Community	Community	Community	Community	
	Dailroad	Railroad,	Railroad,		
Historic Properties	Railroad, DOT Garage Ralph Pill,	DOT Garage,	DOT Garage,	NHTI District	
		Ralph Pill,	Ralph Pill,		
		24 Bridge St.,	24 Bridge St.,	INT.	
	24 Bridge St.	NHTI District	NHTI District		





Recommended Preferred Alternative







Project Costs

Bow Concord I-93 Improvements Project *Preferred* Alternative Cost Matrix (Millions \$)

SEGMENT	Concept	Construction \$	Right-of-Way \$	Engineering and Permitting \$	Mitigation \$	Utility \$	Total Project \$
I-89 Area	к	\$58.0	\$1.15	\$5.80	\$0.58	\$0.00	\$65.6
Exit 12	F	\$29.5	\$0.01	\$2.95	\$0.30	\$1.00	\$33.8
Exit 13	В	\$34.5	\$0.01	\$3.45	\$0.35	\$0.00	\$38.4
Exit 14/15	F2	\$111.4	\$0.27	\$11.14	\$1.11	\$1.00	\$125.0
To	tal	\$233.4	\$1.4	\$23.3	\$2.3	\$2.0	\$262.8

(Assessed Value)

(10% of Constr.)

(1% of Constr + any Major Items.)





Next Steps

- Complete Environmental Document
- Develop Corridor Plan
 - Blueprint for Corridor
 - Set Priorities
- Conduct Public Hearing
- Environmental Determination
- Construction
 - o Begin 2024
 - Not Fully Funded









Questions & Answers

www.i93bowconcord.com

